Wichita Area Metropolitan Planning Organization

The Public Comment Period for 2023-2026 Transportation Improvement Program Amendment #5 Is Open

The Wichita Area Metropolitan Planning Organization (WAMPO) has opened the public comment period for Amendment 5 to the FFY2023-FFY2026 Transportation Improvement Program (TIP), September 1, 2023, through September 15, 2023. Public comments received during this 15-day period will be reported to and considered by the WAMPO Transportation Policy Body, which will decide whether to revise the document prior to final approval on October 10, 2023.

A TIP is required for a metropolitan area to receive federal transportation funds. Demonstrating a planned approach, all regionally significant and/or federally funded transportation projects in the WAMPO region are required to be included in the TIP. These projects may include highway, road, or bridge construction projects, operations and maintenance of the transportation system, equipment purchases, such as replacement buses, and transportation planning initiatives, among other project types. Changes to and additions of specific projects are often required before the development of the next new TIP, so WAMPO conducts regularly scheduled amendments to the TIP, usually about four per year.

For more information, visit <u>www.wampo.org</u> or contact Ashley Bryers, WAMPO Transportation Planning Manager, at 316.779.1313 or by email at <u>wampo@wampo.org</u>.

WAMPO is the Metropolitan Planning Organization (MPO) for the Wichita metropolitan region. MPOs are federally required regional policy bodies in urbanized areas with populations over 50,000. MPOs recognize the critical links between transportation and other societal goals, such as economic health, air quality, social equity, environmental resource consumption, and overall quality of life.

Locally, the Wichita Area Metropolitan Planning Organization (WAMPO) is responsible, in cooperation with the State of Kansas and Wichita Transit, for carrying out the metropolitan transportation planning process in 22 cities and 3 counties in South Central Kansas.

WAMPO fully complies with Title VI of the Civil Rights Act of 1964 and related statutes and regulations in all programs and activities. For more information, or to obtain a Title VI Discrimination Complaint Form, see <u>www.wampo.org</u> or call 316.779.1313.

Transportation Improvement Program (TIP) Amendment #5 2023-2026

Staff Contact: Ashley Bryers, Transportation Planning Manager wampo@wampo.org | 316-779-1313



Updated: 9/8/2023

Public Review & Comment Schedule

Activity	Date	Location	Purpose					
Public Review & Comment Period	September 1, 2023, thru September 15, 2023	Electronic Review: <u>www.wampo.org/transportation-</u> <u>improvement-program</u> Hard copy documents are available upon request.	opportunity to review and comment on the proposed amendment. Comments will be accepted in person, via phone, or in writing. A summary of the comments received will be provided to the TPB prior to final action.					
		271 W. Third St. N, Ste. 208 Wichita, KS 67202	Please submit comments to: <u>wampo@wampo.org</u>					
Technical Advisory Committee (TAC) Meeting	Monday, September 25 10:00 AM	271 W. Third St. N, Rm. 203 Wichita, KS 67202 & via Zoom	There is an additional opportunity for public input at this meeting, under the standing Public Comments agenda item. The TAC is scheduled to make a formal recommendation on the proposed amendment at this meeting.					
Transportation Policy Body (TPB) Meeting	Tuesday, October 10 3:00 PM	271 W. Third St. N, Rm. 203 Wichita, KS 67202 & via Zoom	There is an additional opportunity for public input at this meeting, under the standing Public Comments agenda item. The TPB is scheduled to take formal action on the proposed amendment at this meeting.					

WAMPO's public participation process also satisfies Wichita Transit's public participation requirements for their Program of Projects.

Background

WAMPO's Transportation Improvement Program (TIP) is an on-going program that assigns funding to specific highway, road, bridge, transit, bicycle, pedestrian, and other transportation projects in the region. Inclusion in the TIP is federally required before any federal funds can be made available for use on a project.

The current TIP covers projects that are expected to be active during Federal Fiscal Years (FFYs) 2023 through 2026; it includes 123 projects, with a combined cost of \$1.56 billion. The complete project list and additional project information can be found on WAMPO's website, at https://www.wampo.org/transportation-improvement-program.

Amendment #5 Summary

Regular opportunities are provided to project sponsors to request changes during the project development process. Requests for new projects or requests for significant changes to scope or cost are considered as formal Amendments and require formal approval by the WAMPO Transportation Policy Body (TPB). Smaller, administrative changes* are processed by staff.

Amendment #5 requests for changes were accepted for 20 projects. Of these,

- 14 will require formal action
- 6 were administrative changes*

*Administrative Changes: requested changes include activities like small adjustments in the cost estimate or schedule

Amendment #5 Total Financial Impact: + \$28,318,938

Affected Projects

WAMPO ID	LEAD AGENCY	PROJECT TITLE	% CHANGE	COST CHANGE	COST BEFORE	COST AFTER	CHANGE REASON	ACTION	NARRATIVE DESCRIPTION
BP-23-02	City of Bel Aire	53rd Street, Oliver to Woodlawn Multi- Use Path	N/A	\$404,628	\$0	\$404,628	New project.	Amendment 5	New project (\$404,628).
BP-23-03	City of Valley Center	Seneca St Multiuse Path	N/A	\$591,185	\$0	\$591,185	New project.	Amendment 5	New project (\$591,185).
40-522	City of Wichita	Redbud Path from Woodlawn to K-96	31.5%	\$1,734,019	\$5,500,000	\$7,234,019	Edit the title, limits, and scope. Add MPO-CRP funding, Increase in the cost estimate. Add Utility Relocation phase. Split Preliminary Engineering phase between FFY2023 and FFY2024. Split Construction phase between FFY2025 and FFY2026 (all federal funding is in FFY2025).	Amendment 5	Change Title from "Redbud Path. Woodlawn to K-96" to "Redbud Path from Woodlawn to K-96". Change Limits from "Redbud Path, Woodlawn to K-96" to "Redbud Path from Woodlawn to K-96". Change Scope from "Construct a multi-use path with a rock shoulder for runners from Woodlawn to K-96. Crossings at mile line roadways (Woodlawn, Rock, Webb, and Greenwich)will be addressed (signals, a bridge, or other means) with the project. The existing 3 bridges will be evalauted but will more than likely be replaced with the project. The existing 3 bridges will be evalauted but will more than likely be replaced with the project. The oxisting 3 bridges will be evalauted but will project will evaluated grade separation options at Rock, Webb, and Greenwich. Mile line roadways that are not grade separated will be improved to provide a safe crossing area. Landscaping and lighting will be evaluated with the project." Add 2023 Local Orstruction funding in the amount of \$100,000. Add 2025 Local Construction funding in the amount of \$100,000. Add 2025 Local Construction funding in the amount of \$100,000. Add 2025 Local Construction funding in the amount of \$100,000. Remove 2026 Local Construction funding from \$4,500,000 to \$2,200,000. Remove 2026 Local Construction funding from \$4,500,000 to \$2,203,000. Prove 2026 Local Construction funding from \$4,500,000 to \$2,203,000. Remove 2026 Local Construction funding in the amount of \$100,000. Add 2025 MPO-CRP Construction funding in the amount of \$2,234,019/31.5%).
R-19-16	City of Wichita	West St., Harry to Pawnee	4.2%	\$995,167	\$23,931,551	\$24,926,718	Edit the scope. Add a project note. Small increase in project cost, to be paid with local funds. Split Utility Relocation phase between FFY2022 and FFY2023. Split Construction phase between FFY2021, FFY2022, and FFY2023 (federal funding remains entirely in FFY2023).	Amendment 5	Change Scope from "Construct 5 lane roadway with pedestrian, signal upgrades, and drainage improvements. West/Pawnee/Southwest Boulevard intersection will be partially realigned." to "Construct 5-lane roadway with pedestrian amenities, traffic signal upgrades, and drainage improvements. West/Pawnee/Southwest Boulevard intersection will also be re-constructed. The project includes waterline and sanitary sever work." Change Project Notes from "On the Construction phase, the participating costs are \$16,466,514. On the Construction Engineering phase, the entire \$1,049,786 cost is participating. The sum of all participating costs is \$17,516,300. "to "On the Construction phase, the participating costs are \$16,466,514. On the Construction phase, the entire \$1,049,786 cost is participating. The sum of all participating costs is \$17,516,300. The \$2,720,000 of Local \$s in 2023 is for water line and sanitary sewer work to be completed during construction. These are non-participating costs." Add 2022 Local Utility Relocation funding from \$686,666 to \$2,720,000. Increase 2023 Local Vultity Relocation funding from \$686,656 to \$2,720,000. Increase 2021 Local Preliminary Engineering funding from \$500,000 to \$959,448. Remove 2022 Local Preliminary Engineering funding from \$500,000 to \$959,448. Remove 2023 Local Row-acquisition funding from \$562,552 to \$1,530,103. Remove 2023 Local Row-acquisition funding from \$57,476,555 to \$2,151,733. Add 2021 Local Construction funding from \$7,476,555 to \$2,151,733. Add 2022 Local Construction funding in the amount of \$189,551. Decrease 2023 Local Construction funding from \$44,762,505 to \$2,50,193. Add 2021 Local Construction funding in the amount of \$12,40,552. Add 2021 Local Construction funding in the amount of \$12,40,552. Add 2021 Local Construction funding from \$7,476,555 to \$2,50,157,33. Add 2021 Local Construction funding in the amount of \$1,839,551. Decrease 2023 Local Construction funding in the amount of \$1,839,551. Decrease 2023 Local Construction funding i
T-23-02	City of Wichita	Multimodal Facility (MMF)	N/A	\$1,250,000	\$0	\$1,250,000	New project, distinct from "Delano Transit Center" (40- 570), on the same site.	Amendment 5	New project (\$1,250,000).
40-511	Sedgwick County	Maple Street Pathway	0.0%	\$0	\$1,975,000	\$1,975,000	Add MPO-CRP funding. Use Advance Construction to move portion of MPO-TA funding from FFY2025 to FFY2026.	Amendment 5	Decrease 2025 MPO-TA Construction non-AC funding from \$507,813 to \$267,762. Increase 2025 Local Construction spending to be paid back later through MPO-TA Advance Construction arrangement from \$652,360 to \$892,411. Increase 2026 MPO-TA AC conversion payback for Construction from \$652,360 to \$892,411. Add 2025 MPO-CRP Construction non-AC funding in the amount of \$39,827. Decrease 2025 Local Construction funding from \$339,827 to \$300,000. Overall project cost unchanged (\$1,975,000).
B-23-10	кдот	I-135: Bridge #048 (85th Street) located 5.44 miles North of I-235 in Park City	59.1%	\$210,000	\$355,200	\$565,200	Increase in project cost, to be paid with state funds.	Amendment 5	Increase 2023 State Preliminary Engineering funding from \$29,600 to \$47,100. Increase 2023 State Construction funding from \$296,000 to \$471,000. Increase 2023 State Construction Engineering funding from \$29,600 to \$47,100. Overall project cost increased from \$355,200 to \$565,200 (+\$210,000/\$9.1%).
B-23-15	крот	K-96: Bridge #271 and #272 (Maize Road) located 15.5 miles east of the Reno/Sedgwick county line	N/A	\$3,621,000	\$0	\$3,621,000	New project.	Amendment 5	New project (\$3,621,000).
B-23-16	KDOT	I-135: Bridge #299 located at junction I- 135/U.S. 54/Kellogg Avenue	N/A	\$9,490,000	\$0	\$9,490,000	New project.	Amendment 5	New project (\$9,490,000).
B-23-17		K-96: bridge #279 on 45th Street over K- 96 westbound and eastbound lanes located at the K-96/45th Street junction	N/A	\$1,013,000	\$0	\$1,013,000	New project.	Amendment 5	New project (\$1,013,000).
B-23-18	KDOT	-135: bridge #011 on the northbound K- 15 to I-135 ramp over Gypsum Creek located 1.18 miles north of I-35	N/A	\$581,000	\$0	\$581,000	New project.	Amendment 5	New project (\$581,000).

WAMPO ID	LEAD AGENCY	PROJECT TITLE	% CHANGE	COST CHANGE	COST BEFORE	COST AFTER	CHANGE REASON	ACTION	NARRATIVE DESCRIPTION
ITS-23-03	крот	Wichita TMC ITS Yearly Operating and	N/A	\$1,500,000	\$0	\$1,500,000		Amendment 5	New project (\$1,500,000).
	крот	Maintenance Budget Sedgwick County: Half mile west of K- 254 and Rock Road intersection east to K- 254 and Greenwich Road intersection	N/A	\$800,000	\$0		New project.	Amendment 5	New project (\$800,000).
T-23-03	Wichita Transit	FTA 5339 Low No Program: Electric Van Purchase	N/A	\$4,614,478	\$0	\$4,614,478	New project.	Amendment 5	New project (\$4,614,478).
40-056	City of Wichita	Wichita Intelligent Transporation System - E 21st St N	0.0%	\$0	\$5,500,000	\$5,500,000	Partial shift from MPO-CMAQ funding to MPO-STBG funding,	Administrative Adjustment 4.1	Decrease 2025 MPO-CMAQ Construction non-AC funding from \$1,753,605 to \$1,671,648. Increase 2025 MPO-STBG Construction non-AC funding from \$178,136 to \$260,093. Overall project cost unchanged (\$5,500.00).
40-517	City of Wichita	Douglas, Seneca to Meridian	0,0%	SO	\$5,775,000	\$5,775,000	Move project back from FFY2024 to FFY2025. Remove Advance Construction arrangement on federal funding. Replace MPO- CMAQ and MPO-TA-STBG funding with MPO-STBG funding.	Administrative Adjustment 4.1	Remove 2024 MPO-CMAQ Construction funding in the amount of \$383,445. Remove 2024 MPO-CMAQ Construction Engineering funding in the amount of \$285,841. Remove 2024 MPO-TA-STBC Construction funding in the amount of \$245,910. Remove 2024 MPO-TA-STBC Construction funding in the amount of \$245,910. Remove 2024 MPO-STBG AC conversion payback for Construction in the amount of \$135,564. Remove 2025 MPO-STBG AC conversion payback for Construction in the amount of \$2,533,240. Add 2025 MPO-STBG Construction non-AC funding in the amount of \$2,533,240. Add 2025 MPO-STBG Construction non-AC funding in the amount of \$2,533,240. Add 2025 MPO-STBG Construction funding (\$301,841) and Construction Engineering funding (\$26,159) from 2024 to 2025. Move back MPO-TA Construction funding (\$90,000) and Construction Engineering funding (\$78,000) from 2024 to 2025. Move pack MPO-TA construction funding (\$90,000) and Construction Engineering funding (\$78,000) from 2024 to 2025.
R-19-17	City of Wichita	West St., I-235-MacArthur	0.0%	\$0	\$6,192,694	\$6,192,694	Move up portion of MPO-STBG AC conversion from FFY2025 to FFY2024. Partial replacement of MPO-STBG funding with MPO- CMAQ and MPO-TA-STBG funding.	Administrative Adjustment 4.1	Move up \$1,378,760 of MPO-STBG AC conversion payback for Construction from 2025 to 2024. Decrease 2024 MPO-STBG Construction non-AC funding from \$1,268,352 to \$25,156. Add 2024 MPO-CMAQ Construction non-AC funding in the amount of \$669,286. Add 2024 MPO-TA-STBG Construction non-AC funding in the amount of \$573,910. Overall project cost unchanged (\$6,192,694).
40-537	Butler County	SW Butler Rd Improvements from SW 170th St to SW 155th St	0.0%	\$0	\$13,047,000	\$13,047,000	Replace MPO-TA-STBG funding with MPO-STBG funding. Move up portion of MPO-STBG AC conversion from FFY2026 to FFY2025.	Administrative Adjustment 4.1	Remove 2025 MPO-TA-STBG Construction Engineering funding in the amount of \$739,831. Add 2025 MPO-STBG Construction Engineering funding in the amount of \$739,831. Move up \$143,787 of MPO-STBG AC conversion payback for Construction from 2026 to 2025. Overall project cost unchanged (\$13,047,000).
HWY-20-01	KDOT	K-42 in Sedgwick County	9.2%	\$1,514,461	\$16,458,539	\$17,973,000	Small increase in project cost, to be paid with state and KDOT- STBG funds. Move back Construction phase from FFY2025 to FFY2026. Move back KDOT-STBG AC conversion from FFY2025 to FFY2028. Move back state ROW-acquisition spending from FFY2022 to FFY2023.	Administrative Adjustment 4.1	Increase 2020 State Preliminary Engineering spending to be paid back later through KDOT-STBG Advance Construction arrangement from \$1,070,474 to \$1,169,000. Move back KDOT-STBG AC conversion payback for Preliminary Engineering from 2025 to 2028 and increase 2020 State Preliminary Engineering funding from \$267,619 to \$292,200. Increase 2020 State Vtility Relocation spending to be paid back later through KDOT-STBG Advance Construction arrangement from \$160,571 to \$175,300. Move back KDOT-STBG AC conversion payback for Utility Relocation from 2025 to 2028 and increase from \$160,571 to \$175,300. Increase 2022 State Utility Relocation funding from \$40,143 to \$43,800. Move back KDOT-STBG AC conversion funding from 2022 to 2023 and increase from \$200,714 to \$219,200. Remove 2023 State Construction funding from 2022 to 2023 and increase from \$200,714 to \$219,200. Remove 2023 State Construction funding in the amount of \$2,676,185. Remove 2023 State Construction funding in the amount of \$2,872,500. Add 2026 State Construction Engineering funding in the amount of \$29,7,619. Add 2026 State Construction Engineering funding in the amount of \$2,922,500. Add 2026 State Construction Engineering funding in the amount of \$2,922,000. Move back State Construction Engineering spending to be paid back later through KDOT-STBG Advance Construction arrangement from 2023 to 2026 and increase from \$1,070,741 to \$1,169,800. Move back State Construction Engineering spending to be paid back later through KDOT-STBG Advance Construction arrangement from 2023 to 2026 and increase from \$1,070,741 to \$1,169,000. Move back KDOT-STBG AC conversion payback for Construction from 2025 to 2028 and increase from \$1,070,741 to \$1,169,800. Move back KDOT-STBG AC conversion payback for Construction Engineering from 2025 to 2028 and increase from \$1,070,741 to \$1,169,000. Move back KDOT-STBG AC conversion payback for Construction Engineering from 2025 to 2028 and increase from \$1,070,741 to \$1,169,000. Move back KDOT-STBG AC conversion payback for Construct
T-23-01	Wichita Transit	Paratransit Vehicle Replacement	0.0%	\$0	\$1,200,000	\$1,200,000	Update Administrative and Engineering contacts.	Administrative Adjustment 4.1	Change Administrative Contact from "Raven Alexander" to "Tonja Howard". Change Administrative Contact Phone # from "(316) 352-4868" to "(316) 352-4807". Change Administrative Contact E-Mail from "ralexander@wichita.gov" to "thoward@wichita.gov". Change Engineering Contact from "Raven Alexander" to "Tonja Howard". Change Engineering Contact Phone # from "(316) 352-4868" to "(316) 352-4807". Change Engineering Contact Phone # from "(316) 352-4868" to "(316) 352-4807". Change Engineering Contact E-Mail from "ralexander@wichita.gov" to "thoward@wichita.gov". Overall project cost unchanged (51,200,000).
Total				\$28,318,938	\$79,934,984	\$108,253,922			

*"Amendment 5" projects require formal action by the WAMPO TPB. Administrative Adjustment 4.1 projects do not require formal action.

Partner and Stakeholder Consultation

WAMPO worked extensively with regional planning partners, which include the Kansas Department of Transportation (KDOT) and Wichita Transit, as well as all of our member jurisdictions.

In advance of this amendment, WAMPO coordinated with several KDOT bureaus and alerted project sponsors of necessary project changes. WAMPO conducted an open Call for Changes to project sponsors and worked closely with representatives of our planning partners and member jurisdictions to review particular projects. WAMPO staff also engaged with the Transportation Policy Body and Technical Advisory Committee (which includes representatives of public transportation and the freight community) on this amendment.

Public Comments

A 15-day public comment period is planned during September 2023.

MTP Consistency

Federal regulations require the TIP to be "consistent with the region's Metropolitan Transportation Plan, or MTP" meaning that the projects in the TIP must be listed in or otherwise demonstrated as consisted with the MTP.

After accounting for the proposed changes, the TIP is consistent with the REIMAGINED MOVE 2040 MTP.

Fiscal Constraint Analysis

Federal regulations require that the TIP be "fiscally constrained," meaning that there are enough projected revenues to cover the costs of the projects listed in the TIP. After accounting for the proposed changes, the TIP is fiscally constrained for the period FFY2023-FFY2026.

Anticipated Funding a	ind Financing
Federal Funding	\$100 million
State Funding	\$504 million
Local Funding	\$424 million
Debt Financing	\$155 million
Total	\$1.18 billion
Anticipated (Costs
Maintenance and Operations	\$186 million
Debt Service	\$181 million
TIP Projects	\$764 million
Total	\$1.13 billion
ANTICIPATED FUNDING AND FINANCING ANTIC	IPATED COSTS BALANCE
\$1.18 billion \$1.1	3 billion \$50 milliid

WAMPO Suballocated Funds

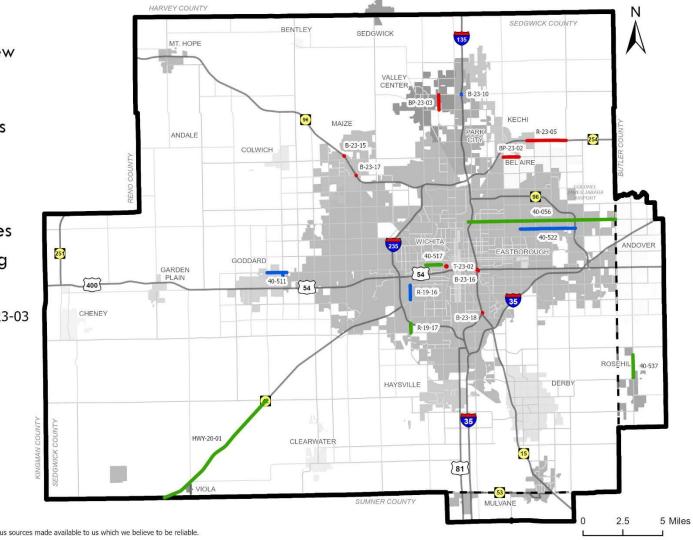
The below table tracks the use of WAMPO suballocated funds over the four-year period of the FFY2023-FFY2026 TIP, using the most recent information received on funding availability and reflecting changes made through proposed Amendment #5.

N N									FFY2023						FF	Y2024					FF	Y2025					EEY.	2026			L
N N									\$998,002	\$1,310,328		\$5,558,680	\$78,870			\$756,652	\$2,646,863	\$3,403,516	\$1	\$1		\$0				\$0		\$0	\$1,336,535	\$1,336,536	ł
Network <t< td=""><td></td><td></td><td></td><td>Obligation</td><td>Limitation</td><td></td><td>\$1,865,612</td><td></td><td>\$1,403,762</td><td>\$1,336,535</td><td></td><td></td><td>\$9,340,322</td><td>\$1,865,612</td><td></td><td>\$1,403,762</td><td>\$1,336,535</td><td>\$13,946,231</td><td>\$9,340,322</td><td>\$1,865,612</td><td></td><td>\$1,403,762</td><td>\$1,336,535</td><td>\$13,946,231</td><td>\$9,340,322</td><td>\$1,865,612</td><td></td><td>\$1,403,762</td><td>\$1,336,535</td><td>\$13,946,231</td><td>t</td></t<>				Obligation	Limitation		\$1,865,612		\$1,403,762	\$1,336,535			\$9,340,322	\$1,865,612		\$1,403,762	\$1,336,535	\$13,946,231	\$9,340,322	\$1,865,612		\$1,403,762	\$1,336,535	\$13,946,231	\$9,340,322	\$1,865,612		\$1,403,762	\$1,336,535	\$13,946,231	t
		Deo	ogligations fr				\$0 \$0		\$0 \$0	50		\$1,565,162	50	50		50	50	50	50	\$0 \$0		50	50	SU	5	50		50 50	50	50	ſ
						\$0	\$0		\$0	\$0		\$0	\$0	\$0		\$0	\$0	\$0	\$0	\$0		50	\$0	sc	sc sc	\$0		\$0	\$0	\$0	í
				Total Federal Fund	ds Available	\$16,100,315	-\$78,869		\$2,401,764	\$2,646,863	\$0	\$21,070,073	\$9,419,192	\$1,786,744		\$2,160,414	\$3,983,398	\$17,349,748	\$9,340,323	\$1,865,613		\$1,403,762	\$4,027,691	\$16,637,389	\$9,340,323	\$1,865,613		\$1,403,762	\$2,673,070	\$15,282,768	1
									EEV2023							2024						V2025					EEV	2026		r	
No. No. No. No. No.	WAMPO ID	KDOT ID	Agency	Project		STBG	CMAQ	TA		CRP	HIP	Total	STBG	CMAQ			CRP	Total	STBG	CMAQ			CRP	Total	STBG	CMAQ			CRP	Total	Project Total
No No No No No No <td></td> <td></td> <td>City of</td> <td></td> <td></td> <td>\$7,624,761</td> <td></td> <td>\$377,296</td> <td>\$516,532</td> <td></td> <td>\$8,518,589</td>			City of			\$7,624,761		\$377,296	\$516,532																						\$8,518,589
Norm Norm Norm Norm No	R-19-16	N-0720-01		West St., Harry to Pawnee		\$7 624 761	\$0	\$277 296	\$516 522	\$0	ŝn																				\$0 \$8,518,589
No. No. No. No. No.			City of	Meridian, from Ford (77th St. N.)			20		<i>4510,551</i>	10	90																				\$7,373,315
	R-19-07	N-0711-01										\$0															-				\$0
Phy Phy Phy Phy<							\$0	\$751,284	\$0	\$0	\$602.064																				\$7,373,315 \$1.837.336
Image: Proper term Image: Properterm Image: Proproperterm Image: Properterm Im	40-508	N-0738-01									3083,004																				\$358,246
			County	Mitch Mitchell Floodway			\$0	\$0	\$0	\$0	\$683,064	\$2,195,582																			\$2,195,582
N N	40.500		Wichita	Wichita Transit Network Redesign		\$262,135						\$262,135																			\$262,135
Part Part Part Part Part Part Part Part	40.505		Transit	Plan		\$262.135	\$0	\$0	\$0	\$0	\$0	\$262.135																			\$262,135
No No No No No <td></td> <td></td> <td>City of</td> <td>Seneca & 63rd Street Rike Ped</td> <td>Direct</td> <td></td> <td></td> <td></td> <td></td> <td></td> <td></td> <td></td> <td></td> <td></td> <td>\$756,652</td> <td></td> <td></td> <td>\$756,652</td> <td></td> <td>\$756,652</td>			City of	Seneca & 63rd Street Rike Ped	Direct										\$756,652			\$756,652													\$756,652
Part Part Part Part P	40-538	N-0753-01											**	**	\$756 ***	én	¢0.	\$756 453													\$0 \$756,652
Photo Photo <th< td=""><td></td><td></td><td>1</td><td></td><td></td><td></td><td></td><td></td><td></td><td></td><td></td><td></td><td>ŞU</td><td>\$0</td><td></td><td></td><td>\$0</td><td></td><td></td><td></td><td></td><td></td><td></td><td></td><td></td><td></td><td></td><td></td><td></td><td></td><td>\$200,000</td></th<>			1										ŞU	\$0			\$0														\$200,000
Norm <	P-23-03		WAMPO															\$0													\$0
Note Note <th< td=""><td></td><td></td><td></td><td>Palatance</td><td></td><td></td><td></td><td></td><td></td><td></td><td></td><td></td><td>\$0</td><td></td><td>\$200,000</td><td>\$0</td><td>\$0</td><td></td><td></td><td></td><td></td><td></td><td></td><td></td><td></td><td></td><td></td><td></td><td></td><td></td><td>\$200,000</td></th<>				Palatance									\$0		\$200,000	\$0	\$0														\$200,000
Net Net <td>40-545</td> <td></td> <td>KDOT</td> <td>WICHway Video Wall</td> <td></td> <td></td> <td></td> <td></td> <td></td> <td></td> <td></td> <td></td> <td></td> <td>\$400,000</td> <td></td> <td></td> <td></td> <td>\$400,000</td> <td></td> <td>\$400,000 \$0</td>	40-545		KDOT	WICHway Video Wall										\$400,000				\$400,000													\$400,000 \$0
No. No. <td></td> <td></td> <td></td> <td>,</td> <td></td> <td></td> <td></td> <td></td> <td></td> <td></td> <td></td> <td></td> <td>\$0</td> <td></td> <td>\$0</td> <td>\$0</td> <td>\$0</td> <td></td> <td>\$400,000</td>				,									\$0		\$0	\$0	\$0														\$400,000
Net Net <td>10.541</td> <td></td> <td>City of</td> <td>Notice Dates Dealling and</td> <td></td> <td></td> <td></td> <td></td> <td></td> <td></td> <td></td> <td></td> <td>\$5,743,662</td> <td>\$717,457</td> <td>\$338,012</td> <td></td> <td></td> <td>\$6,799,131</td> <td></td> <td>\$6,799,131</td>	10.541		City of	Notice Dates Dealling and									\$5,743,662	\$717,457	\$338,012			\$6,799,131													\$6,799,131
No. No. <td>40-541</td> <td></td> <td>Derby</td> <td>Nelson Drive Realignment</td> <td></td> <td></td> <td></td> <td></td> <td></td> <td></td> <td></td> <td></td> <td>\$5,743,662</td> <td>\$717.457</td> <td>\$338.012</td> <td>\$0</td> <td>\$0</td> <td>\$6,799,131</td> <td></td> <td>\$0 \$6,799,131</td>	40-541		Derby	Nelson Drive Realignment									\$5,743,662	\$717.457	\$338.012	\$0	\$0	\$6,799,131													\$0 \$6,799,131
n n			City of		Direct									1																	\$2,433,853
Photo Photo <th< td=""><td>INT-19-01</td><td>N-0693-01</td><td></td><td>Oliver and Kechi Rd. Intersection</td><td></td><td></td><td></td><td></td><td></td><td></td><td></td><td></td><td></td><td></td><td></td><td></td><td></td><td>\$0</td><td></td><td></td><td></td><td></td><td></td><td></td><td></td><td></td><td></td><td></td><td></td><td></td><td>\$0</td></th<>	INT-19-01	N-0693-01		Oliver and Kechi Rd. Intersection														\$0													\$0
Prode Prod Prode Prode													\$2,271,613	\$0	\$162,240	\$0														+	\$2,433,853 \$292,242
Table Normal and any angle Normal any	BP-23-02				ACCP													\$0													\$0
Product Main			Alfe	Multi-Use Path									\$0	\$0	\$0	\$0															\$292,242
Image: border Image: border Image: border Image: bor	T-22-02			Multimodal Facility (MME)													\$1,000,000														\$1,000,000
Norm Norm Col Col </td <td>1 25 62</td> <td></td> <td>Wichita</td> <td>Multimodul Fuchty (MMI)</td> <td></td> <td></td> <td></td> <td></td> <td></td> <td></td> <td></td> <td></td> <td>\$0</td> <td>\$0</td> <td>\$0</td> <td>\$0</td> <td>\$1,000,000</td> <td></td> <td>\$1,000,000</td>	1 25 62		Wichita	Multimodul Fuchty (MMI)									\$0	\$0	\$0	\$0	\$1,000,000														\$1,000,000
Pict Wein Wein <th< td=""><td></td><td></td><td>City of</td><td></td><td></td><td></td><td></td><td></td><td></td><td></td><td></td><td></td><td></td><td>\$669,286</td><td>\$129,600</td><td>\$573,910</td><td></td><td></td><td></td><td></td><td></td><td></td><td></td><td>\$0</td><td>0</td><td></td><td></td><td></td><td></td><td></td><td>\$1,397,952</td></th<>			City of											\$669,286	\$129,600	\$573,910								\$0	0						\$1,397,952
Applic bit in the properties of the properis of the properime difference of the properties of the	R-19-17		Wichita	West St., I-235-MacArthur										\$669.296	\$129 600	\$572.910	\$0			¢0	\$0	\$0	\$0								\$2,796,202 \$4,194,154
h h			Church										31,405,510	\$005,200	J115,000	3515,510		32,110,111		30	\$328.000		10								\$3,912,000
bit bit< bit< bit bit< bit<	40-517			Douglas, Seneca to Meridian																				\$0)						\$0
Photo Value Value Constraine																			\$3,584,000	\$0	\$328,000	\$0	\$0								\$3,912,000 \$417,310
L Centre Centre <td>BP-23-03</td> <td></td> <td></td> <td>Seneca St Multiuse Path</td> <td></td> <td>3417,310</td> <td>3417,310</td> <td>2</td> <td></td> <td></td> <td></td> <td></td> <td></td> <td>\$417,510</td>	BP-23-03			Seneca St Multiuse Path																			3417,310	3417,310	2						\$417,510
h h			Center																\$0	\$0	\$0	\$0									\$417,310
Image: state	40.522			Redbud Path from Woodlawn to H																			\$2,234,019	\$2,234,019	9						\$2,234,019
here Carry Date Date <t< td=""><td>40-522</td><td></td><td>Wichita</td><td>96</td><td></td><td></td><td></td><td></td><td></td><td></td><td></td><td></td><td></td><td></td><td></td><td></td><td></td><td></td><td>\$0</td><td>\$0</td><td>\$0</td><td>\$0</td><td>\$2,234,019</td><td>\$2,234,019</td><td></td><td></td><td></td><td></td><td></td><td></td><td>\$2,234,019</td></t<>	40-522		Wichita	96															\$0	\$0	\$0	\$0	\$2,234,019	\$2,234,019							\$2,234,019
Normal And Angle And Angle Angl			City of																\$2,187,587		\$140,000										\$2,327,587
Hut Standard Linguage Sector Sector <t< td=""><td>40-510</td><td></td><td></td><td>17th St N, I-135 to Hillside</td><td></td><td></td><td></td><td></td><td></td><td></td><td></td><td></td><td></td><td></td><td></td><td></td><td></td><td></td><td>40.407.507</td><td>40</td><td></td><td>40</td><td>40</td><td>\$0</td><td></td><td></td><td></td><td></td><td></td><td></td><td>\$0 \$2,327,587</td></t<>	40-510			17th St N, I-135 to Hillside															40.407.507	40		40	40	\$0							\$0 \$2,327,587
Abstract			Durther	curp de palace																Ş U		50	20							SO	
Image: constraint of the state of	40-537				ACCP														\$1,151,369					\$1,151,369	\$6,625,821						\$7,777,190
Acc Column Column <td></td> <td></td> <td>-</td> <td></td> <td></td> <td></td> <td></td> <td>T</td> <td></td> <td>\$1,891,200</td> <td>\$0</td> <td></td> <td>\$0</td> <td>\$0</td> <td></td> <td></td> <td>\$0</td> <td>\$0</td> <td>\$0</td> <td>\$0</td> <td>\$6,625,821</td> <td>\$9,065,021 \$427,589</td>			-					T											\$1,891,200	\$0		\$0	\$0			\$0	\$0	\$0	\$0	\$6,625,821	\$9,065,021 \$427,589
Image: control of con	40-511			Maple Street Pathway								+									3.581,762		\$39,821	3427,585 \$0			\$892,411			\$892.411	
40.06 CC /r - - - - - - - 5.01/371 - <th< td=""><td></td><td></td><td>County</td><td>,</td><td></td><td></td><td></td><td></td><td></td><td></td><td></td><td></td><td></td><td></td><td></td><td></td><td></td><td></td><td>\$0</td><td>\$0</td><td>\$387,762</td><td>\$0</td><td>\$39,827</td><td></td><td></td><td>\$0</td><td></td><td>\$0</td><td>\$0</td><td></td><td>\$1,320,000</td></th<>			County	,															\$0	\$0	\$387,762	\$0	\$39,827			\$0		\$0	\$0		\$1,320,000
Marchine Specific Test i Tes	40.056																		\$260,093	\$1,865,613				\$2,125,706	5	61.047.074				\$0	\$2,125,706
April Bigs Bigs <t< td=""><td>40-056</td><td>1</td><td>Wichita</td><td>System - E 21st St N</td><td></td><td></td><td></td><td></td><td></td><td></td><td></td><td></td><td></td><td></td><td></td><td></td><td></td><td></td><td>\$260.093</td><td>\$1.865.613</td><td>\$0</td><td>\$0</td><td>\$0</td><td>\$2.125.706</td><td>\$0</td><td></td><td>\$0</td><td>\$0</td><td>\$0</td><td></td><td></td></t<>	40-056	1	Wichita	System - E 21st St N															\$260.093	\$1.865.613	\$0	\$0	\$0	\$2.125.706	\$0		\$0	\$0	\$0		
40-50 Derby Improvements Procession Figure State State <td></td> <td></td> <td>City of</td> <td>Rock Road Corridor</td> <td>Direct</td> <td></td> <td>, .eepeee</td> <td>, <i>,,</i>,</td> <td></td> <td></td> <td>+-</td> <td></td> <td></td> <td></td> <td></td> <td>\$810,924</td> <td></td> <td></td> <td>\$3,793,967</td>			City of	Rock Road Corridor	Direct														, .eepeee	, <i>,,</i> ,			+-					\$810,924			\$3,793,967
Total Programmed 516,021,465,503 50 51,128,588 5516,552 50 558,1064 517,666,557 59,418,191 51,786,743 51,586,504 557,1910 51,292,24 51,465,639 59,40,272 51,865,613 51,403,762 50 52,298,154 51,552,50 599,411 50,0524 50 53,753,950 51,210,210,210 51,210,210,210 51,210,210 51,210,210 51,210,210 51,210,210 51,210,210 51,210,210 51,210,210 51,210,210 51,210,210 51,210,210,210,210,210,210,210,210,210,21	40-540	1															-								40.000.040	44	4.0		44	\$0	\$0
	L	1		Total Pr		\$16.021.445	\$0	\$1.128.580	\$516,532	\$0	\$683.064	\$17.666.557	\$9,419,191	\$1,786.743	\$1,586 504	\$573.910	\$1,292,242	\$14,658 590	\$9,340,322	\$1,865,613	\$1,403,762	śn	\$2,691,156	\$15.300.853			\$0 \$892,411		\$0 \$0		\$3,793,967 \$60.885,770
				Federal Fun	ds Balance	\$78,870	-\$78,869		\$756,652	\$2,646,863	N/A	\$3,403,516	\$1	\$1		\$0		\$2,691,158	\$1	\$0		\$0	\$1,336,535	\$1,336,536	-\$268,541	-\$81,958			\$2,673,070		

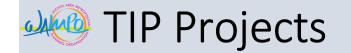


2023-2026 Transportation Improvement Program **Amendment 5 Projects**

- Amendment 5 New Projects Amendment 5 **Amended Projects** Administrative
- Adjustment 4.1 Projects
- **County Boundaries** WAMPO Planning Boundary
- *T-23-01, T-23-03, and ITS-23-03 are not mappable



The information shown on this map is compiled from various sources made available to us which we believe to be reliable.



Total (using ACCP, not AC)

\$6,555

\$26,215

2023-2026 TIP Amendment 23-05

New Project														
Lead Agency City of	Bel Aire			WAMPO I.	.D. BP-23-02		KDOT Proj	ject I.D.		Last TIP Action 23-05				
Project Title 53rd	d Street, Oliv	ver to Woodla	wn Multi-U	se Path										
Project Limits Oliv	er - Woodla	wn												
· ·		10' multi-use miscellaneous	. ,	0 0		and termina	iting at the e	existing sidev	valk locate	d in the sou	theast corner of 53r			
Primary Mode Ped	/Bike	Bike,	/ped compo	nent? 🗹		Partial	ly or Fully in	: Butler Cou	ınty⊡ Se	edgwick Cou	inty 🗹 Sumner Cou			
Administrative Cont	act		Eng	gineering Co	ontact									
Anne Stephens, PE			Kei	n Lee, PE										
City of Bel Aire			Ga	rver										
316-744-2451 x 133			31	5-221-3029										
astephens@belairel	<s.gov< td=""><td></td><td>kw</td><td>lee@garver</td><td>usa.com</td><td></td><td></td><td></td><td></td><td></td><td></td></s.gov<>		kw	lee@garver	usa.com									
Project Notes														
FFY Fund Type	AC/ACCP	AC Fund Source	UT	PE	ROW	CON	CE	IMP	CAP	OP	Total			
2024 Federal: MPO-CRP			\$0	\$0	\$0	\$264,886	\$27,356	\$0	\$0	\$0	\$292,242			
2024 Local			\$6,555	\$26,215	\$6,555	\$66,222	\$6,839	\$0	\$0	\$0	\$112,386			
	Total (using AC, not ACCP)			\$26,215	\$6,555	\$331,108	\$34,195	\$0	\$0	\$0	\$404,628			

\$6,555

\$331,108

\$34,195

\$0

\$0

\$0

\$404,628

iteli i i oječi									
Lead Agency City of Vall	ey Center WAMPO I.D. BP-23-03	KDOT Project I.D.	Last TIP Action 23-05						
Project Title Seneca S	t Multiuse Path								
Project Limits Seneca	treet, Ford St to 5th St								
Project Scope Constru	t a 10-foot multi use concrete path along the west side o	f Seneca St.							
Primary Mode Ped/Bik	Bike/ped component? 🗹	Partially or Fully in: Butler County \Box	Sedgwick County \blacksquare Sumner County \Box						
Administrative Contact	Engineering Contact								
Brent Clark	Gage Scheer								
City of Valley Center	PEC								
316-755-7310	316-206-1308	316-206-1308							
bclark@valleycenterks.c	rg gage.scheer@pec1.com								

Project Notes This project is part of a larger street project, to upgrade Seneca from Ford St to 5th Street, and it is assumed that should this project be awarded WAMPO funding, the sidewalk and larger street project will be designed and constructed together.

FFY	Fund Type	AC/ACCP	AC Fund Source	UT	PE	ROW	CON	CE	IMP	CAP	OP	Total
2025 Fede	eral: MPO-CRP			\$0	\$0	\$0	\$370,943	\$46,367	\$0	\$0	\$0	\$417,310
2025 Loca	al			\$11,590	\$46,367	\$11,590	\$92,736	\$11,592	\$0	\$0	\$0	\$173,875
		Total (usi	ng AC, not ACCP)	\$11,590	\$46,367	\$11,590	\$463,679	\$57,959	\$0	\$0	\$0	\$591,185
Total (using ACCP, not AC)		\$11,590	\$46,367	\$11,590	\$463,679	\$57,959	\$0	\$0	\$0	\$591,185		

Amend/Adjus Lead Agency C	-			WAMPO I.	D. 40-522	KDOT Project I.D.				Last TIP Action 23-05			
Project Title	Redbud Path	from Woodlawr	to K-96										
Project Limits	Redbud Path	from Woodlawr	n to K-96										
Project Scope	foot rock shou Rock, Webb, a	ulder. The four f	oot shoulde Mile line roa	r allow runn adways that	ers to run oi	n an area th	at isn't paved	d. The proje	ct will eval	uated grade se	ncrete path, and a four eparation options at . Landscaping and		
Primary Mode	Ped/Bike	Bike,	/ped compo	nent? 🔽		Partial	ly or Fully in:	Butler Cou	inty Se	edgwick Count	y ✔ Sumner County□		
Administrative Shawn Mellies City of Wichita 316-268-4632 smellies@wich			Sha City 316	gineering Co awn Mellies y of Wichita 5-268-4632 ellies@wichi									
Project Notes		CP AC Fund Source	UT	PE	ROW	CON	CE	IMP	CAP	OP	Total		
2023 Local			\$0	\$300,000	\$0	\$0	\$0	\$0	\$0	\$0	\$300,000		
2024 Local			\$100,000	\$400,000	\$100,000	\$0	\$0	\$0	\$0	\$0	\$600,000		
2025 Federal: MP	D-CRP		\$0	\$0	\$0	\$2,234,019	\$0	\$0	\$0	\$0	\$2,234,019		
2025 Local			\$0	\$0	\$0	\$1,350,000	\$750,000	\$0	\$0	\$0	\$2,100,000		
2026 Local			\$0	\$0	\$0	\$2,000,000	\$0	\$0	\$0	\$0	\$2,000,000		
		using AC, not ACCP)	\$100,000	\$700,000	\$100,000	\$5,584,019	\$750,000	\$0	\$0	\$0	\$7,234,019		
	Total (using ACCP, not AC) \$100,000				\$100,000	\$5,584,019	\$750,000	\$0	\$0	\$0	\$7,234,019		

Amend/Adjust Project							
Lead Agency City of Wichita	WAMPO I.D. R-19-16	KDOT Project I.D. N-0720-01	Last TIP Action 23-05				
Project Title West St., Harry to Pawnee							
Project Limits West Street from Harry to Pawnee							
Project Scope Construct 5-lane roadway with peder intersection will also be re-construct		grades, and drainage improvements. West, ne and sanitary sewer work.	/Pawnee/Southwest Boulevard				
Primary Mode Road - Other Road Bike/ped co	mponent? 🗹	Partially or Fully in: Butler County Sec	dgwick County 🗹 Sumner County□				
Administrative Contact	Engineering Contact						
Shawn Mellies	Shawn Mellies						
City of Wichita	City of Wichita						
(316)268-4632	(316)268-4632						
smellies@wichita.gov	smellies@wichita.gov						

Project Notes On the Construction phase, the participating costs are \$16,466,514. On the Construction Engineering phase, the entire \$1,049,786 cost is participating. The sum of all participating costs is \$17,516,300. The \$2,720,000 of Local \$s in 2023 is for water line and sanitary sewer work to be completed during construction. These are non-participating costs.

FFY	Fund Type	AC/ACCP	AC Fund Source	UT	PE	ROW	CON	CE	IMP	CAP	OP	Total
2018	Local			\$0	\$265,000	\$0	\$0	\$0	\$0	\$0	\$0	\$265,000
2021	Local			\$0	\$959,448	\$0	\$1,240,552	\$0	\$0	\$0	\$0	\$2,200,000
2022	Local			\$686,866	\$0	\$1,530,103	\$1,839,591	\$0	\$0	\$0	\$0	\$4,056,560
2023	Federal: KDOT-STBG			\$0	\$0	\$0	\$4,000,642	\$0	\$0	\$0	\$0	\$4,000,642
2023	Federal: MPO-STBG			\$0	\$0	\$0	\$7,024,761	\$600,000	\$0	\$0	\$0	\$7,624,761
2023	Federal: MPO-TA			\$0	\$0	\$0	\$377,296	\$0	\$0	\$0	\$0	\$377,296
2023	Federal: MPO-TA-STBG			\$0	\$0	\$0	\$516,532	\$0	\$0	\$0	\$0	\$516,532
2023	Local			\$2,720,000	\$0	\$0	\$2,915,733	\$250,194	\$0	\$0	\$0	\$5,885,927
		Total (usi	ng AC, not ACCP)	\$3,406,866	\$1,224,448	\$1,530,103	\$17,915,107	\$850,194	\$0	\$0	\$0	\$24,926,718
		Total (usi	ng ACCP, not AC)	\$3,406,866	\$1,224,448	\$1,530,103	\$17,915,107	\$850,194	\$0	\$0	\$0	\$24,926,718

New Project											
Lead Agency Ci	ty of Wichita	WAMPO I.D. T-23-02	KDOT Proje	ct I.D.	Last TIP Action 23-05						
Project Title	Multimodal Facility (MM	٨F)									
Project Limits	The MMF will be constr	ructed west of Sycamore between Texas & Bu	irton								
Project Scope	The new MMF will inclu	de scooter and bicycle storage, and electric v	vehicle charging station	ns within the attac	hed parking structure.						
Primary Mode	Transit	Bike/ped component? √	Partially or Fully in:	Butler County	Sedgwick County 🗹	Sumner County					
Administrative	Contact	Engineering Contact									
Paul Gunzelma	n	Paul Gunzelman									
City of Wichita		City of Wichita	City of Wichita								
(316)268-4393		(316)268-4393	(316)268-4393								
pgunzelman@v	wichita.gov	pgunzelman@wichita.gov									

Project Notes The Multimodal Facility is anticipated to break ground late 2023. This project is related to and will be part of the TIP Project - Delano Transit Center.

FFY	Fund Type	AC/ACCP AC Fund Source	UT	PE	ROW	CON	CE	IMP	CAP	OP	Total
2024 I	Federal: MPO-CRP		\$0	\$0	\$0	\$1,000,000	\$0	\$0	\$0	\$0	\$1,000,000
2024 l	Local		\$0	\$0	\$0	\$250,000	\$0	\$0	\$0	\$0	\$250,000
		Total (using AC, not ACCP)	\$0	\$0	\$0	\$1,250,000	\$0	\$0	\$0	\$0	\$1,250,000
		Total (using ACCP, not AC)	\$0	\$0	\$0	\$1,250,000	\$0	\$0	\$0	\$0	\$1,250,000

Lead Agency C	ounty of Sedgwick - Publi	c Works WAMPO I.D. 40-511	KDOT Project I.D. N-0759-01	Last TIP Action 23-05
Project Title	Maple Street Pathway			
Project Limits	Maple St from 183rd St	W to Wellcrest Circle in Pike Addition, ar	d 167th St W from Maple St to Explorer St i	n the Goddard School Addition.
Project Scope	terminus of the Goddar 1/4 mile east of 167th S	d sidewalk and extends east along Maple	gs, drainage structures and amenities. The p St to the existing sidewalk constructed arou uth along 167th St W from Maple down to E	und the Wellcrest Circle cul-de-sac located
Primary Mode	Ped/Bike	Bike/ped component? 🗹	Partially or Fully in: Butler County \Box	Sedgwick County 🗹 🛛 Sumner County 🗌

Primary Mode Ped/Bike	Bike/ped component? 🗹
Administrative Contact	Engineering Contact
Lynn Packer	Lynn Packer
Sedgwick County	Sedgwick County
(316) 660-1766	(316) 660-1766
lynn.packer@sedgwick.gov	lynn.packer@sedgwick.gov

FFY Fund Type	AC/ACCP	AC Fund Source	UT	PE	ROW	CON	CE	IMP	CAP	OP	Total
2022 Local			\$0	\$125,000	\$0	\$0	\$0	\$0	\$0	\$0	\$125,000
2023 Local			\$0	\$0	\$100,000	\$0	\$0	\$0	\$0	\$0	\$100,000
2024 Local			\$100,000	\$0	\$0	\$0	\$0	\$0	\$0	\$0	\$100,000
2025 Federal: MPO-CRP			\$0	\$0	\$0	\$39,827	\$0	\$0	\$0	\$0	\$39,827
2025 Federal: MPO-TA			\$0	\$0	\$0	\$267,762	\$120,000	\$0	\$0	\$0	\$387,762
2025 Federal: MPO-TA	AC	Local	\$0	\$0	\$0	\$892,411	\$0	\$0	\$0	\$0	\$892,411
2025 Local			\$0	\$0	\$0	\$300,000	\$30,000	\$0	\$0	\$0	\$330,000
2026 Federal: MPO-TA	ACCP		\$0	\$0	\$0	\$892,411	\$0	\$0	\$0	\$0	\$892,411
	Total (us	ing AC, not ACCP)	\$100,000	\$125,000	\$100,000	\$1,500,000	\$150,000	\$0	\$0	\$0	\$1,975,000
	Total (us	ing ACCP, not AC)	\$100,000	\$125,000	\$100,000	\$1,500,000	\$150,000	\$0	\$0	\$0	\$1,975,000

Lead Agency KD	ООТ	WAMPO I.D. B-23-10	KDOT Project I.D. KA-6934-0	1 Last TIP Action 23-05
Project Title	I-135: Bridge #048 (85t	h Street) located 5.44 miles North of I-235 in	Park City	
Project Limits	I-135: Bridge #048 (85t	h Street) located 5.44 miles North of I-235 in	Park City	
Project Scope	Milling and overlay with	h patching as needed		
Primary Mode	Bridge - Highway	Bike/ped component?	Partially or Fully in: Butler County \Box	Sedgwick County ☑ Sumner County□
Administrative (Allison Smith KDOT 785-296-0341 allison.smith@k		Engineering Contact Mike Longshaw KDOT 316-337-6767 mike.longshaw@ks.gov		

FFY	Fund Type	AC/ACCP	AC Fund Source	UT	PE	ROW	CON	CE	IMP	CAP	OP	Total
2023 State	e			\$0	\$0	\$0	\$471,000	\$47,100	\$0	\$0	\$0	\$518,100
2023 State	e			\$0	\$47,100	\$0	\$0	\$0	\$0	\$0	\$0	\$47,100
		Total (usi	ng AC, not ACCP)	\$0	\$47,100	\$0	\$471,000	\$47,100	\$0	\$0	\$0	\$565,200
		Total (usi	ng ACCP, not AC)	\$0	\$47,100	\$0	\$471,000	\$47,100	\$0	\$0	\$0	\$565,200

KDOT

FFY

7852960342

Project Notes

2023 State

2026 State

2023 Federal: NHPP

2026 Federal: NHPP

2028 Federal: NHPP

allison.smith@ks.gov

Fund Type

AC/ACCP AC Fund Source

State

State

Total (using AC, not ACCP)

Total (using ACCP, not AC)

AC

AC

ACCP

Lead Agency KDOT WAMPO I.D. B-23-15 KDOT Project I.D. KA-6959-01 Last TIP Action 23-05 Project Title K-96: Bridge #271 and #272 (Maize Road) located 15.5 miles east of the Reno/Sedgwick county line Project Limits K-96: Bridge #271 and #272 (Maize Road) located 15.5 miles east of the Reno/Sedgwick county line Bridge #271: Redeck with grade raise. #272: Redeck Project Scope Bike/ped component? Partially or Fully in: Butler County Sedqwick County Sumner County Primary Mode Bridge - Highway Administrative Contact Engineering Contact Mike Longshaw Allison Smith

CON

\$2,228,000

\$2,228,000

\$2,785,000

\$2,785,000

\$557,000

\$0

\$0

CE

\$0

\$0

\$223,000

\$56,000

\$223,000

\$279,000

\$279,000

IMP

\$0

\$0

\$0

\$0

\$0

\$0

\$0

CAP

\$0

\$0

\$0

\$0

\$0

\$0

\$0

OP

\$0

\$0

\$0

\$0

\$0

\$0

\$0

Total

\$446,000

\$111,000

\$613,000

\$2,451,000

\$2,897,000

\$3,621,000

\$3,621,000

KDOT

UT

\$0

\$0

\$0

\$0

\$0

\$0

\$0

3163376767

ΡE

\$446,000

\$111,000

\$446,000

\$557,000

\$557,000

\$0

\$0

mike.longshaw@ks.gov

ROW

\$0

\$0

\$0

\$0

\$0

\$0

\$0

17

Lead Agency KDOT	WAMPO I.D. B-23-16	KDOT Project I.D. KA-6962-01	Last TIP Action 23-05
Project Title I-135: Bridge #299 located at ju	nction I-135/U.S. 54/Kellogg Avenue		
Project Limits I-135: Bridge #299 located at ju	nction I-135/U.S. 54/Kellogg Avenue		
Project Scope Redeck bridge #299 on I-135 in	Sedgwick County		
Primary Mode Bridge - Highway Bike/p	ed component?	Partially or Fully in: Butler County \Box	Sedgwick County 🗹 Sumner County
Administrative Contact Allison Smith KDOT 7852960342 allison.smith@ks.gov	Engineering Contact Mike Longshaw KDOT 3163376767 mike.longshaw@ks.gov		

FFY	Fund Type	AC/ACCP	AC Fund Source	UT	PE	ROW	CON	CE	IMP	CAP	OP	Total
2023	Federal: NHPP	AC	State	\$0	\$1,314,000	\$0	\$0	\$0	\$0	\$0	\$0	\$1,314,000
2023	State			\$0	\$146,000	\$0	\$0	\$0	\$0	\$0	\$0	\$146,000
2025	Federal: NHPP	AC	State	\$0	\$0	\$0	\$6,570,000	\$657,000	\$0	\$0	\$0	\$7,227,000
2025	State			\$0	\$0	\$0	\$730,000	\$73,000	\$0	\$0	\$0	\$803,000
2028	Federal: NHPP	ACCP		\$0	\$1,314,000	\$0	\$6,570,000	\$657,000	\$0	\$0	\$0	\$8,541,000
		Total (usi	ng AC, not ACCP)	\$0	\$1,460,000	\$0	\$7,300,000	\$730,000	\$0	\$0	\$0	\$9,490,000
		Total (usi	ng ACCP, not AC)	\$0	\$1,460,000	\$0	\$7,300,000	\$730,000	\$0	\$0	\$0	\$9,490,000

Lead Agency KDOT	WAMPO I.D. B-23-17	KDOT Project I.D. KA-7007-0	1 Last TIP Action 23-05
Project Title K-96: bridge #279 on 45th Street over	er K-96 westbound and eastbour	nd lanes located at the K-96/45th Street	junction
Project Limits bridge #279 on 45th Street over K-9	06		
Project Scope Bridge Replacement			
Primary Mode Bridge - Highway Bike/ped co	pmponent?	Partially or Fully in: Butler County \Box	Sedgwick County 🗹 Sumner County 🗌
Administrative Contact	Engineering Contact		
Allison Smith	Mike Longshaw		
KDOT	KDOT		
7852960342	3163376767		
allison.smith@ks.gov	mike.longshaw@ks.gov		

Project Notes This project is authorized for PE Only. Total project cost is estimated at \$8,807 K and this should be used for planning purposes only.

FFY	Fund Type	AC/ACCP	AC Fund Source	UT	PE	ROW	CON	CE	IMP	CAP	OP	Total
2024	Federal: BRF	AC	State	\$0	\$810,000	\$0	\$0	\$0	\$0	\$0	\$0	\$810,000
2024	State			\$0	\$203,000	\$0	\$0	\$0	\$0	\$0	\$0	\$203,000
2029	Federal: BRF	ACCP		\$0	\$810,000	\$0	\$0	\$0	\$0	\$0	\$0	\$810,000
		Total (usi	ng AC, not ACCP)	\$0	\$1,013,000	\$0	\$0	\$0	\$0	\$0	\$0	\$1,013,000
	Total (using ACCP, not AC)			\$0	\$1,013,000	\$0	\$0	\$0	\$0	\$0	\$0	\$1,013,000

Lead Agency K	DOT	WAMPO I.D. B-23-18	KDOT Project I.D. KA	-7008-01	Last TIP Ac	tion 23-05
Project Title	I-135: bridge #011 on th	ne northbound K-15 to I-135 ramp over Gyp	osum Creek located 1.18 miles no	rth of I-35	5	
Project Limits	I-135: bridge #011 on th	ne northbound K-15 to I-135 ramp over Gyp	osum Creek			
Project Scope	Bridge Replacement					
Primary Mode	Bridge - Highway	Bike/ped component?	Partially or Fully in: Butler Co	ounty	Sedgwick County 🗹	Sumner County
Administrative	Contact	Engineering Contact				
Allison Smith		Mike Longshaw				
KDOT		KDOT				
7852960342		3163376767				
allison.smith@	ks.gov	mike.longshaw@ks.gov				

Project Notes This project is authorized for PE Only. Total project cost is estimated at \$5,091K and this should be used for planning purposes only.

FFY	Fund Type	AC/ACCP	AC Fund Source	UT	PE	ROW	CON	CE	IMP	CAP	OP	Total
2023	Federal: BRF	AC	State	\$0	\$523,000	\$0	\$0	\$0	\$0	\$0	\$0	\$523,000
2023	State			\$0	\$58,000	\$0	\$0	\$0	\$0	\$0	\$0	\$58,000
2029	Federal: BRF	ACCP		\$0	\$523,000	\$0	\$0	\$0	\$0	\$0	\$0	\$523,000
		Total (usi	ng AC, not ACCP)	\$0	\$581,000	\$0	\$0	\$0	\$0	\$0	\$0	\$581,000
	Total (using ACCP, not AC)			\$0	\$581,000	\$0	\$0	\$0	\$0	\$0	\$0	\$581,000

Lead Agency KDOT	WAMPO I.D. ITS-23-03	KDOT Project I.D. KA-1832-24	Last TIP Action 23-05
Project Title Wichita TM	CITS Yearly Operating and Maintenance Budget		
Project Limits WAMPO rea	gion		
Project Scope Wichita TM	CITS Yearly Operating and Maintenance Budget		
Primary Mode Technology	Bike/ped component?	Partially or Fully in: Butler County \Box	Sedgwick County 🗹 Sumner County
Administrative Contact Allison Smith KDOT 7852960342 allison.smith@ks.gov	Engineering Contact Mike Longshaw KDOT 3163376767 mike.longshaw@ks.gov		

FFY	Fund Type	AC/ACCP AC Fund So	irce UT	PE	ROW	CON	CE	IMP	CAP	OP	Total
2024 St	tate		\$0	\$1,500,000	\$0	\$0	\$0	\$0	\$0	\$0	\$1,500,000
		Total (using AC, not AC	CP) \$0	\$1,500,000	\$0	\$0	\$0	\$0	\$0	\$0	\$1,500,000
		Total (using ACCP, not	AC) \$0	\$1,500,000	\$0	\$0	\$0	\$0	\$0	\$0	\$1,500,000

Lead Agency KDOT WAMPO I.D. R-23-05 KDOT Project I.D. KA-7155-01 Last TIP Action 23-05 Project Title Sedgwick County: Half mile west of K-254 and Rock Road intersection east to K-254 and Greenwich Road intersection Project Limits Half mile west of K-254 and Rock Road intersection east to K-254 and Greenwich Road intersection Project Scope Discovery for K-254 Rock Rd, Webb Rd and Greenwich Rd Primary Mode Road - Highway Bike/ped component? Partially or Fully in: Butler County □ Sedgwick County ☑ Sumner County □ Administrative Contact Engineering Contact Mike Longshaw Allison Smith KDOT KDOT 785-296-0341 316-337-6767 allison.smith@ks.gov mike.longshaw@ks.gov

FFY	Fund Type	AC/ACCP	AC Fund Source	UT	PE	ROW	CON	CE	IMP	CAP	OP	Total
2023 State				\$0	\$800,000	\$0	\$0	\$0	\$0	\$0	\$0	\$800,000
		Total (usi	ng AC, not ACCP)	\$0	\$800,000	\$0	\$0	\$0	\$0	\$0	\$0	\$800,000
		Total (usi	ng ACCP, not AC)	\$0	\$800,000	\$0	\$0	\$0	\$0	\$0	\$0	\$800,000

item i roject						
Lead Agency Tr	ansit - Wichita Transit	WAMPO I.D. T-23-03	KDOT Proje	ect I.D.	Last TIP Ac	ction 23-05
Project Title	FTA 5339 Low No Progr	ram: Electric Van Purchase				
Project Limits	Wichita Urbanized Area	a				
Project Scope	Replace gas diesel cuta	way paratransit vans with battery electric v	ehicles including infrast	ructure and necess	sary equipment	
Primary Mode	Transit	Bike/ped component?	Partially or Fully in:	Butler County 🗹	Sedgwick County 🗹	Sumner County √
Administrative	Contact	Engineering Contact				
Tonja Howard		Tonja Howard				
Wichita Transit		Wichita Transit				


(316) 352-4807

thoward@wichita.gov

(316) 352-4807

thoward@wichita.gov

FFY Fund Type	AC/ACCP AC Fund Source	UT	PE	ROW	CON	CE	IMP	CAP	OP	Total
2022 Federal: FTA 5339		\$0	\$0	\$0	\$0	\$0	\$0	\$54,078	\$0	\$54,078
2022 Federal: FTA 5339		\$0	\$0	\$0	\$0	\$0	\$0	\$1,126,950	\$0	\$1,126,950
2022 Federal: FTA 5339		\$0	\$0	\$0	\$0	\$0	\$0	\$2,770,050	\$0	\$2,770,050
2022 Local		\$0	\$0	\$0	\$0	\$0	\$0	\$13,520	\$0	\$13,520
2022 Local		\$0	\$0	\$0	\$0	\$0	\$0	\$161,050	\$0	\$161,050
2022 Local		\$0	\$0	\$0	\$0	\$0	\$0	\$488,830	\$0	\$488,830
	Total (using AC, not ACCP)	\$0	\$0	\$0	\$0	\$0	\$0	\$4,614,478	\$0	\$4,614,478
	Total (using ACCP, not AC)	\$0	\$0	\$0	\$0	\$0	\$0	\$4,614,478	\$0	\$4,614,478



2023-2026 TIP Administrative Adjustment 23-04.1

Amend/Adjust Project

Lead Agency City of Wichita

WAMPO I.D. 40-056

KDOT Project I.D. N-0760-01

Last TIP Action 23-04.1

Project Title Wichita Intelligent Transporation System - E 21st St N

Project Limits 21st St N, Cleveland St. to 159th St. E

Project Scope Traffic signal optimization of 9.25 miles of 21st St N from Cleveland Ave to 159th St E. Project includes 24 signalized intersections and crosswalks, and the installation of conduit and fiber, which will connect to existing KDOT fiber along I-135 and K-96. Traffic signals will be connected to the City's central traffic management system. KDOT's project to expand K-96 to 6 lanes (096-087 KA-6099-02) will result in a diversion of traffic onto the adjacent 21st St arterial, which runs parallel to the K-96 project. The signal optimization will increase the operational effeciency and capacity of 21st St N to meet existing needs and to accommodate the increased demand resulting from the K-96 project.

Primary Mode Technology	Bike/ped component?	Partially or Fully in: Butler County \Box	Sedgwick County 🗹	Sumner County
Administrative Contact	Engineering Contact			
Shawn Mellies	Shawn Mellies			
City of Wichita	City of Wichita			
316-268-4632	316-268-4632			
smellies@wichita.gov	smellies@wichita.gov			

FFY	Fund Type	AC/ACCP	AC Fund Source	UT	PE	ROW	CON	CE	IMP	CAP	OP	Total
2024	Local			\$0	\$250,000	\$0	\$0	\$0	\$0	\$0	\$0	\$250,000
2025	Federal: MPO-CMAQ			\$0	\$0	\$0	\$1,671,648	\$193,965	\$0	\$0	\$0	\$1,865,613
2025	Federal: MPO-CMAQ	AC	Local	\$0	\$0	\$0	\$1,947,571	\$0	\$0	\$0	\$0	\$1,947,571
2025	Federal: MPO-STBG			\$0	\$0	\$0	\$260,093	\$0	\$0	\$0	\$0	\$260,093
2025	Local			\$0	\$0	\$0	\$1,120,688	\$56,035	\$0	\$0	\$0	\$1,176,723
2026	Federal: MPO-CMAQ	ACCP		\$0	\$0	\$0	\$1,947,571	\$0	\$0	\$0	\$0	\$1,947,571
		Total (usi	ng AC, not ACCP)	\$0	\$250,000	\$0	\$5,000,000	\$250,000	\$0	\$0	\$0	\$5,500,000
		Total (usi	ng ACCP, not AC)	\$0	\$250,000	\$0	\$5,000,000	\$250,000	\$0	\$0	\$0	\$5,500,000

Amend/Adjus Lead Agency C	· · · · ·	WAMPO I.D. 40-517	KDOT Project I.D.	Last TIP Action 23-04.1
Project Title	Douglas, Seneca to Merid	lian		
Project Limits	Douglas, Seneca to Meric	lian		
Project Scope	section of Douglas and who of curb. If on-street parking	here they should be located. The existin ng is identified as being needed in this c	cles, transit, bikes, and on-street parking) s og roadway is marked as a two-lane roadwa orirdor then curb bulbouts will be built wit c.) will be evaluted with the community as	y but is 50' wide from back of curb to back h the project. Multiple different scenerios
Primary Mode	Road - Other Road	Bike/ped component? 🗌	Partially or Fully in: Butler County \Box	Sedgwick County 🗹 Sumner County 🗌

Primary Mode Road - Other Road	Bike/ped component?	Partially or
Administrative Contact	Engineering Contact	
Shawn Mellies	Shawn Mellies	
City of Wichita	City of Wichita	
316-268-4632	316-268-4632	
smellies@wichita.gov	smellies@wichita.gov	

FFY	Fund Type	AC/ACCP	AC Fund Source	UT	PE	ROW	CON	CE	IMP	CAP	OP	Total
2022 L	₋ocal			\$0	\$150,000	\$0	\$0	\$0	\$0	\$0	\$0	\$150,000
2023 L	₋ocal			\$350,000	\$385,000	\$0	\$0	\$0	\$0	\$0	\$0	\$735,000
2025 F	Federal: MPO-STBG			\$0	\$0	\$0	\$3,298,159	\$285,841	\$0	\$0	\$0	\$3,584,000
2025 F	Federal: MPO-TA			\$0	\$0	\$0	\$301,841	\$26,159	\$0	\$0	\$0	\$328,000
2025 L	_ocal			\$0	\$0	\$0	\$900,000	\$78,000	\$0	\$0	\$0	\$978,000
		Total (usi	ng AC, not ACCP)	\$350,000	\$535,000	\$0	\$4,500,000	\$390,000	\$0	\$0	\$0	\$5,775,000
		Total (usi	ng ACCP, not AC)	\$350,000	\$535,000	\$0	\$4,500,000	\$390,000	\$0	\$0	\$0	\$5,775,000

Lead Agency City of Wichita

WAMPO I.D. R-19-17

KDOT Project I.D.

Project Title West St., I-235-MacArthur

Project Limits West St from I-235 to MacArthur

Project Scope Construct 4-lane lane roadway with pedestrian, signal upgrades, and drainage improvements

Primary Mode Road - Other Road	Bike/ped component? 🗹	Partially or Fully in:	Butler County	Sedgwick County 🗹	Sumner County
Administrative Contact	Engineering Contact				
Sean Mellies	Sean Mellies				
City of Wichita	City of Wichita				
(316)268-4632	(316)268-4632				
smellies@wichita.gov	smellies@wichita.gov				

FFY	Fund Type	AC/ACCP	AC Fund Source	UT	PE	ROW	CON	CE	IMP	CAP	OP	Total
2021	Local			\$0	\$300,000	\$0	\$0	\$0	\$0	\$0	\$0	\$300,000
2022	Local			\$0	\$0	\$450,000	\$0	\$0	\$0	\$0	\$0	\$450,000
2024	Federal: MPO-CMAQ			\$0	\$0	\$0	\$669,286	\$0	\$0	\$0	\$0	\$669,286
2024	Federal: MPO-STBG			\$0	\$0	\$0	\$25,156	\$0	\$0	\$0	\$0	\$25,156
2024	Federal: MPO-STBG	AC	Local	\$0	\$0	\$0	\$2,796,202	\$0	\$0	\$0	\$0	\$2,796,202
2024	Federal: MPO-STBG	ACCP		\$0	\$0	\$0	\$1,378,760	\$0	\$0	\$0	\$0	\$1,378,760
2024	Federal: MPO-TA			\$0	\$0	\$0	\$129,600	\$0	\$0	\$0	\$0	\$129,600
2024	Federal: MPO-TA-STBG			\$0	\$0	\$0	\$573,910	\$0	\$0	\$0	\$0	\$573,910
2024	Local			\$100,000	\$0	\$0	\$1,048,540	\$100,000	\$0	\$0	\$0	\$1,248,540
2025	Federal: MPO-STBG	ACCP		\$0	\$0	\$0	\$1,417,442	\$0	\$0	\$0	\$0	\$1,417,442
		Total (usi	ng AC, not ACCP)	\$100,000	\$300,000	\$450,000	\$5,242,694	\$100,000	\$0	\$0	\$0	\$6,192,694
		Total (usi	ng ACCP, not AC)	\$100,000	\$300,000	\$450,000	\$5,242,694	\$100,000	\$0	\$0	\$0	\$6,192,694

Lead Agency County of Butler		WAMPO I.D. 40-537	KDOT Project I.D.	Last TIP Action 23-04.1
Project Title	SW Butler Rd Improvements from SW 17	0th St to SW 155th St		
Project Limits	0.08 Mi N of SW 170th St, then north 1.4	2 mile to SW 155th.		
Project Scope	Improve SW Butler Rd, including the Eigh	e e		

gutter and intersection improvements at SW 160th St and construction of a new RFB Bridge as part of an overall project to link 2 previous improvement projects. Project will include a 10' wide multi-use path that will connect to a path system in Rose Hill.

Primary Mode Road - Other Road	Bike/ped component? 🗹	Partially or Fully in:	Butler County 🗹	Sedgwick County \Box	Sumner County
Administrative Contact	Engineering Contact				
Darryl Lutz	Darryl Lutz				
Butler County	Butler County				
(316) 322-4101	(316) 322-4101				
dlutz@bucoks.com	dlutz@bucoks.com				

dlutz@bucoks.com

FFY Fund Type	AC/ACCP	AC Fund Source	UT	PE	ROW	CON	CE	IMP	CAP	OP	Total
2023 Local			\$0	\$586,000	\$0	\$0	\$0	\$0	\$0	\$0	\$586,000
2024 Local			\$0	\$400,000	\$235,000	\$0	\$0	\$0	\$0	\$0	\$635,000
2025 Federal: MPO-STBG			\$0	\$0	\$0	\$0	\$739,831	\$0	\$0	\$0	\$739,831
2025 Federal: MPO-STBG	AC	Local	\$0	\$0	\$0	\$7,573,797	\$203,393	\$0	\$0	\$0	\$7,777,190
2025 Federal: MPO-STBG	ACCP		\$0	\$0	\$0	\$947,976	\$203,393	\$0	\$0	\$0	\$1,151,369
2025 Federal: MPO-TA			\$0	\$0	\$0	\$520,000	\$28,000	\$0	\$0	\$0	\$548,000
2025 Local			\$85,000	\$57,200	\$0	\$2,338,203	\$280,576	\$0	\$0	\$0	\$2,760,979
2026 Federal: MPO-STBG	ACCP		\$0	\$0	\$0	\$6,625,821	\$0	\$0	\$0	\$0	\$6,625,821
	Total (us	ing AC, not ACCP)	\$85,000	\$1,043,200	\$235,000	\$10,432,000	\$1,251,800	\$0	\$0	\$0	\$13,047,000
	Total (us	ing ACCP, not AC)	\$85,000	\$1,043,200	\$235,000	\$10,432,000	\$1,251,800	\$0	\$0	\$0	\$13,047,000

Lead Agency KDOT WAMPO I.D. HWY-20-01 KDOT

KDOT Project I.D. KA-5807-01

Project Title K-42 in Sedgwick County

Project Limits K-42: Beginning at the Sumner/Sedgwick County Line thence East to Clonmel

Project Scope Rehabilitate, add 8 foot shoulders from the Sumner County Line North to the K-49 Junction and 10 foot shoulders from the K-49 Junction North. Bridge Extension on Bridge #160, #161, #162 and #163. Culvert Extension on Culvert #533.

Primary Mode Road - Highway	Bike/ped component? 🗌	Partially or Fully in: Butler County \Box	Sedgwick County 🗹	Sumner County
Administrative Contact	Engineering Contact			
Allison Smith	Scott King			
KDOT	KDOT			
785-296-0341	(785)296-3850			
allison.smith@ks.gov	scott.king@ks.gov			

FFY Fund Type	AC/ACCF	AC Fund Source	UT	PE	ROW	CON	CE	IMP	CAP	OP	Total
2020 Federal: KDOT-STBG	AC	State	\$0	\$1,169,000	\$0	\$0	\$0	\$0	\$0	\$0	\$1,169,000
2020 State			\$0	\$292,200	\$0	\$0	\$0	\$0	\$0	\$0	\$292,200
2022 Federal: KDOT-STBG	AC	State	\$175,300	\$0	\$0	\$0	\$0	\$0	\$0	\$0	\$175,300
2022 State			\$43,800	\$0	\$0	\$0	\$0	\$0	\$0	\$0	\$43,800
2023 State			\$0	\$0	\$219,200	\$0	\$0	\$0	\$0	\$0	\$219,200
2026 Federal: KDOT-STBG	AC	State	\$0	\$0	\$0	\$11,689,800	\$1,169,000	\$0	\$0	\$0	\$12,858,800
2026 State			\$0	\$0	\$0	\$2,922,500	\$292,200	\$0	\$0	\$0	\$3,214,700
2028 Federal: KDOT-STBG	ACCP		\$175,300	\$1,169,000	\$0	\$11,689,800	\$1,169,000	\$0	\$0	\$0	\$14,203,100
	Total (us	sing AC, not ACCP)	\$219,100	\$1,461,200	\$219,200	\$14,612,300	\$1,461,200	\$0	\$0	\$0	\$17,973,000
	Total (us	sing ACCP, not AC)	\$219,100	\$1,461,200	\$219,200	\$14,612,300	\$1,461,200	\$0	\$0	\$0	\$17,973,000

Amend/Adjust Project Lead Agency Transit - Wichita Transit KDOT Project I.D. WAMPO I.D. T-23-01 Last TIP Action 23-04.1 Project Title Paratransit Vehicle Replacement Project Limits City of Wichita Project Scope Replace 10 paratransit vehicles. Bike/ped component? Partially or Fully in: Butler County ☐ Sedgwick County ☑ Sumner County ☐ Primary Mode Transit Administrative Contact Engineering Contact Tonja Howard Tonja Howard Wichita Transit Wichita Transit (316) 352-4807 (316) 352-4807 thoward@wichita.gov thoward@wichita.gov

FFY	Fund Type	AC/ACCP AC Fund Source	UT	PE	ROW	CON	CE	IMP	CAP	OP	Total
2023 Loca	al		\$0	\$0	\$0	\$0	\$0	\$0	\$840,000	\$0	\$840,000
2024 Loca	al		\$0	\$0	\$0	\$0	\$0	\$0	\$360,000	\$0	\$360,000
		Total (using AC, not ACCP)	\$0	\$0	\$0	\$0	\$0	\$0	\$1,200,000	\$0	\$1,200,000
		Total (using ACCP, not AC)	\$0	\$0	\$0	\$0	\$0	\$0	\$1,200,000	\$0	\$1,200,000